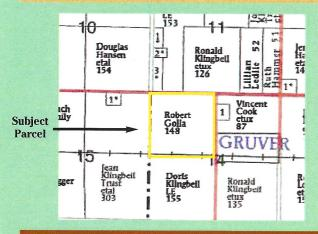
EMMET COUNTY LAND



Wednesday, August 25th, 2021 Sale Starts 10:00 A.M.

Sale Located: Farm Bureau Building, Estherville, IA 51334

SELLING 148 ACRES



F.S.A. INFORMATION

Total Acres	148 Acres
Tillable Acres	145.21 Acres
Corn Base	72.6 Acres
Corn Yield	. 162 Bushels per acre
Soybean Base	72.6 Acres
Soybean Yield	43 Bushels per acre
CSR 2	84.7
Property Tax	\$4.960.00 per year

LEGAL DESCRIPTION

Northwest Quarter (NW ¼) of Section 14, Center Twp. Emmet County IA Physical Description: Corner of Hwy 9 and Hwy N40, 1/4 mile NW of Gruver, IA

TAXES

Taxes are \$4,960.00 per year and will be prorated to the date of closing. Buyers to assume all further taxes on property.

TERMS ON LAND

10% nonrefundable payment, due day of the sale, with balance due on or before December 1st, 2021 or when title is ready. Full terms of the purchase contract available day of sale. The sale is subject to the current tenant's rights.

The current lease will be terminated by the sellers. Sellers guarantee a clear and merchantable title on the property at closing.

All prospective buyers are encouraged to inspect and verify all information provided herein. Property being sold in "AS IS "condition. Final sale is subject to the Sellers approval or rejection. Auction staff and attorneys represent sellers for this transaction. Any announcements made on sale day take precedence over written material.

AUCTION NOTE

The Golla family has made the decision to sell the land. This is an opportunity to purchase farmland with an 84.7 CSR2 that lays level and is under very good farm management. The farm has good drainage and private tile. Call for more info or complete packet. See you sale day.

www.howellrealestateandauction.com

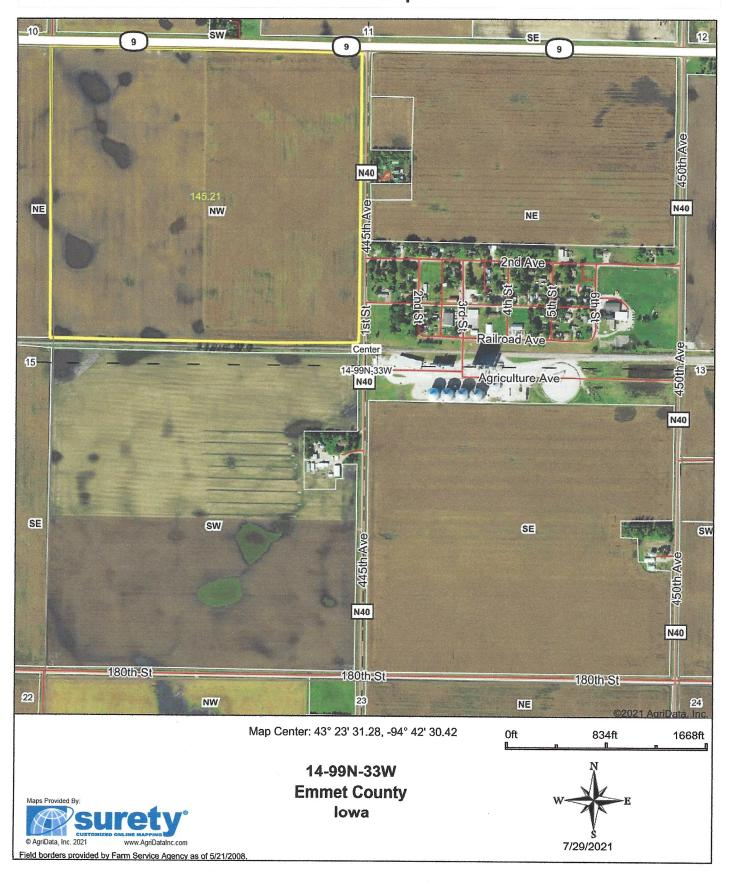
HOWELL
Real Estate
& Auction

220 Central Avenue Estherville, IA 712-362-4844 Larry Howell - 712-260-9693 Mark Howell - 712-260-9690 Gary Helmers - 507-236-2921

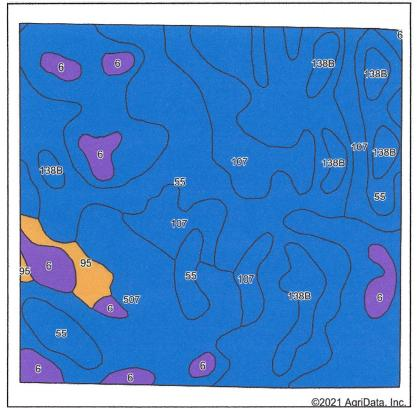
Golla Family - Owner

David Forsyth (Forsyth Law Office) - Attorney

Aerial Map



Soils Map



10 12 11 450th-Ave N40 13 180th-St-22 23©2021 AgriData Inc.

State: Iowa County: **Emmet**

14-99N-33W Location:

Township: Center Acres: 145.21 Date: 7/29/2021

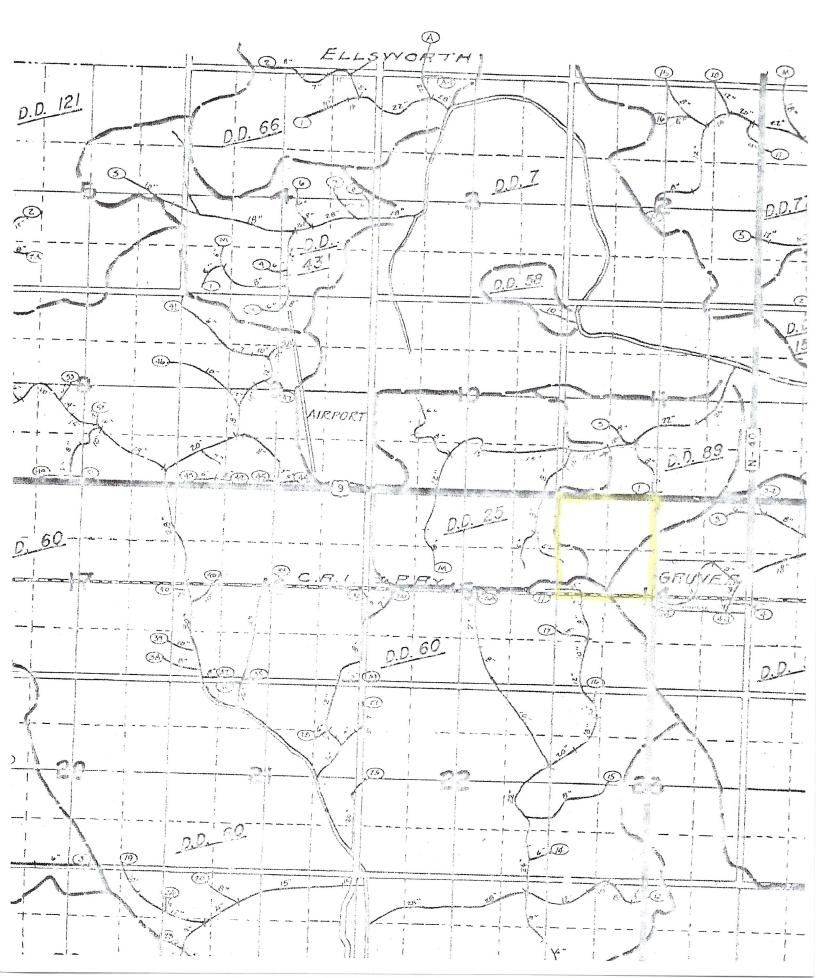




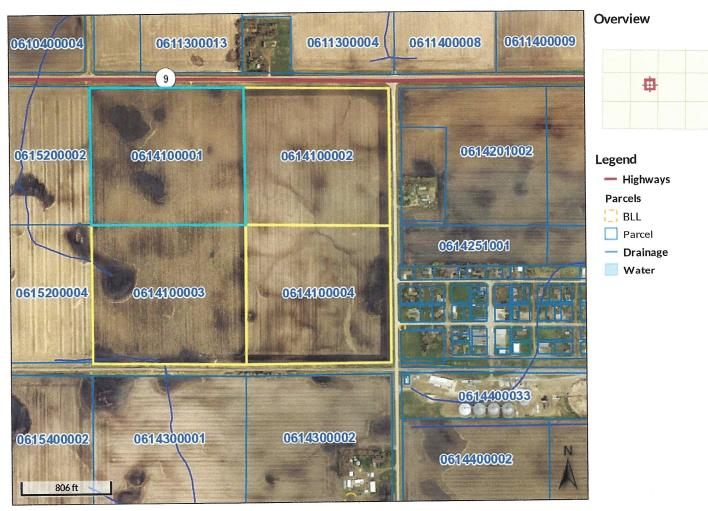
Soils data provided by USDA and NRCS.

OOMO (dia provided by CODIT and Tittee.							-	0
Area	a Symbol: IA063, Soil Area Version: 30								
Code	Soil Description	Acres	Percent of field	CSR2 Legend	Non-Irr Class *c	CSR2**	CSR	*n NCCPI Soybeans	
55	Nicollet clay loam, 1 to 3 percent slopes	57.33	39.5%		lw	89	82		82
507	Canisteo clay loam, 0 to 2 percent slopes	45.76	31.5%		llw	84	73		81
107	Webster clay loam, 0 to 2 percent slopes	21.15	14.6%		llw	86	77		82
6	Okoboji silty clay loam, 0 to 1 percent slopes	9.57	6.6%		lllw	59	53		74
138B	Clarion loam, 2 to 6 percent slopes	8.59	5.9%		lle	89	74		84
95	Harps clay loam, 0 to 2 percent slopes	2.81	1.9%	8888	llw	72	57		82
	Weighted Average					84.7	75.6	*n	81.3

^{**}IA has updated the CSR values for each county to CSR2.
*n: The aggregation method is "Weighted Average using all components"
*c: Using Capabilities Class Dominant Condition Aggregation Method



Beacon Emmet County, IA



Parcel ID Sec/Twp/Rng

0614100001 14-99-33

Property Address District

CNES

Brief Tax Description

NW NW 14 99 33

(Note: Not to be used on legal documents)

Class

Acreage

Alternate ID n/a


38.82

Owner Address GOLLA, ROBERT HERMAN 3205 MEADOW GLEN ST MARION, IA 52302

Date created: 8/5/2021 Last Data Uploaded: 8/5/2021 3:13:54 PM



Beacon Emmet County, IA



Parcel ID Sec/Twp/Rng

District

0614100001

14-99-33

Property Address

Brief Tax Description

CNES

NW NW 14 99 33

(Note: Not to be used on legal documents)

Class

Acreage

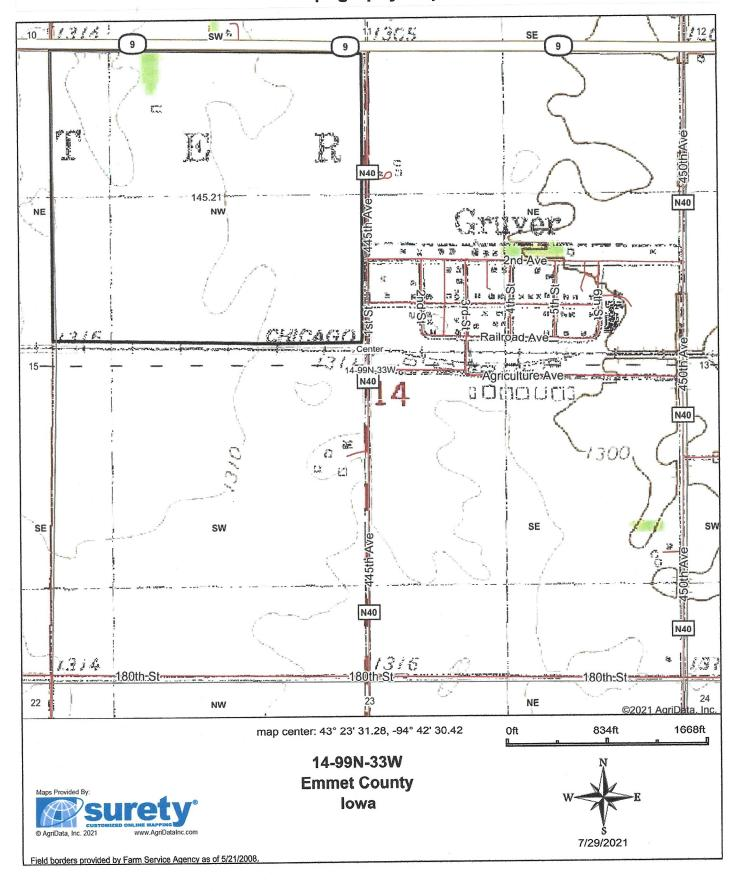
38.82

Owner Address GOLLA, ROBERT HERMAN 3205 MEADOW GLEN ST **MARION, IA 52302**

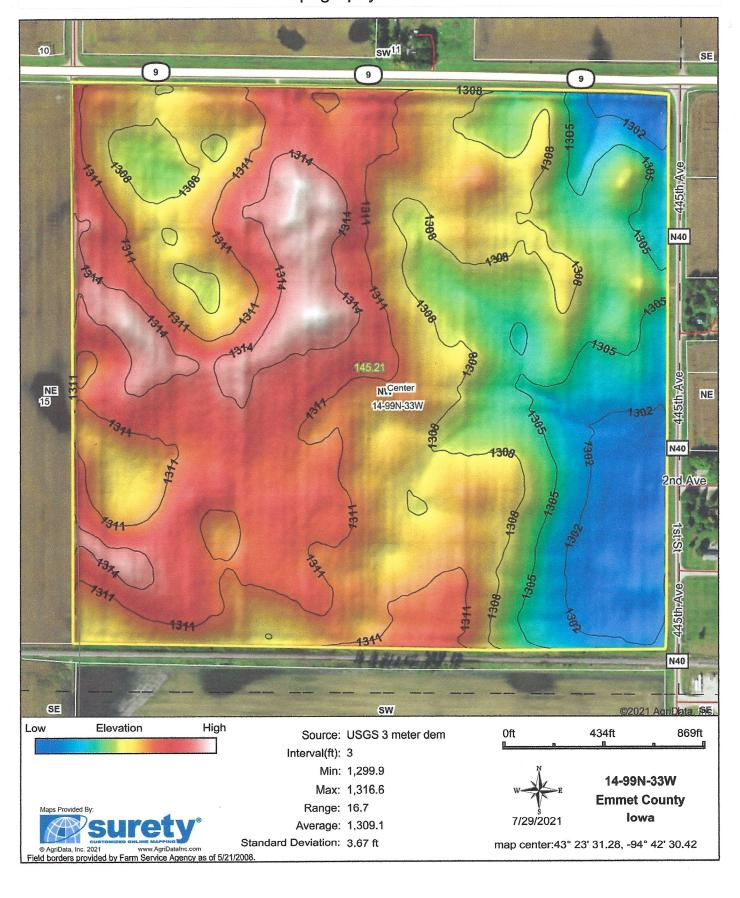
Date created: 8/5/2021 Last Data Uploaded: 8/5/2021 6:30:36 AM



Topography Map



Topography Hillshade



Topography Contours



IOWA

EMMET . * Form: FSA-156EZ United States Department of Agriculture Farm Service Agency

FARM: 63

Prepared: 7/29/21 11:28 AM

Crop Year: 2021

Abbreviated 156 Farm Record

Operator Name

JACOB JOSEPH HIGGINS

Farms Associated with Operator:

See Page 2 for non-discriminatory Statements.

 $19-063-63,\ 19-063-1729,\ 19-063-2609,\ 19-063-3918,\ 19-063-4093,\ 19-063-4146,\ 19-063-4640,\ 19-063-4911,$

27-091-10682

CRP Contract Number(s)

None

Recon ID

None

Transferred From

None

ARCPLC G/I/F Eligibility

Eligible

	Farm Land Data								
Farmland	Cropland	DCP Cropland	WBP	WRP	CRP	GRP	Sugarcane	Farm Status	Number Of Tracts
145.21	145.21	145.21	0.00	0.00	0.00	0.00	0.00	Active	1
State Conservation	Other Conservation	Effective DCP Cropland	Double Cropped		MPL	Acre Election	EWP	DCP Ag.Rel. Activity	Broken From Native Sod
0.00	0.00	145.21	0.00		0.00		0.00	0.00	0.00

Crop Election Choice							
ARC Individual	ARC County	Price Loss Coverage					
None	CORN, SOYBN	None					

DCP Crop Data								
Crop Name	Base Acres	CCC-505 CRP Reduction Acres	PLC Yield	HIP				
Corn	72.60	0.00	162					
Soybeans	72.60	0.00	43					

TOTAL

145.20

: NHEL: No agricultural commodity planted on undetermined fields

0.00

NOTES

Tract Number

: 701

Description

NW1/4 14 99 33 Center

FSA Physical Location

IOWA/EMMET

ANSI Physical Location : IOWA/EMMET

BIA Unit Range Number :

Wetland Status

HEL Status

Wetland determinations not complete

WL Violations

None

Owners

ROBERT HERMAN GOLLA

Other Producers

None

None Recon ID

Tract Land Data									
Farm Land	Cropland	DCP Cropland	WBP	WRP	CRP	GRP	Sugarcane		
145.21	145.21	145.21	0.00	0.00	0.00	0.00	0.00		
State Conservation	Other Conservation	Effective DCP Cropland	Double Cropped	MPL	EWP	DCP Ag. Rel Activity	Broken From Native Sod		
0.00	0.00	145.21	0.00	0.00	0.00	0.00	0.00		



Emmet County, Iowa





Non-Cropland lowa PLSS Tract Boundary Cropland

2021 Program Year
Map Created March 30, 2021

Farm 63 Tract **701**

Wetland Determination Identifiers

Restricted Use

Limited Restrictions

Exempt from Conservation

Tract Cropland Total: 145.21 acres

Exempt non-conservation
Compliance Provisions
United States Department of Agriculture (USDA) Farm Service Agency (FSA) maps are for FSA Program administration only. This map does not represent a legal survey or reflect actual ownership; rather it depicts the information provided directly from the producer and/or National Agricultural Imagery Program (NAIP) imagery. The producer accepts the data 'as is' and assumes all risks associated with its use. USDA-FSA assumes no responsibility for actual or consequential damage incurred as a result of any user's reliance on this data outside FSA Programs. Wetland identifiers do not represent the size, shape, or specific determination of the area. Refer to your original determination (CPA-026 and attached maps) for exact boundaries and determinations or contact USDA Natural Resources Conservation Service (NRCS).

(DATE)
Any producer who does not agree with this determination may request reconsideration from the person making this determination. This request is a prerequisite for any further appeal. The request must be mailed or delivered within 15 days after written notice of the determination is mailed to or otherwise made avail-X BAUG BY to the producer on mailed This determination was hand delivered

The wettand determination was done in the office

CHITS ON FRAM

Not HEL, No SOOWSTER CLUBELL , KUHEL

18. SIGNATUR

27 Auc 87

